


SHADOW PINES



Town Of Penfield 3100 Atlantic Avenue Penfield, New York 14526

SHADOW PINES OVERVIEW

- REVIEW OF
 - SHADOW LAKES/ SHADOW PINES COMMUNITY ADVISORY REPORT (SEPT. 2016)
 - SHADOW PINES LAND USE ADVISORY COMMITTEE FINAL REPORT (APRIL 2019)
- REVIEW OF EXISTING AND PROPOSED VEHICULAR AND PEDESTRIAN CONNECTIVITY TO THE SITE
- DISCUSSION OF POTENTIAL ADDITIONAL USES NOT DELINEATED WITHIN THE SHADOW PINES ADVISORY COMMITTEE REPORTS
- DISCUSSION OF POTENTIAL THIRD-PARTY INVOLVEMENT
 - SCOUT TROOPS, PENFIELD SCHOOL DISTRICT, PENFIELD REC
 - ROCHESTER CROSS-COUNTRY SKI FOUNDATION
 - GENESEE OFF-ROAD CYCLISTS
 - OTHER AREAWIDE CLUBS AND ORGANIZATIONS
- CONFIRMATION OF POTENTIAL AND PRIORITY OF USES AND USERS WITH TOWN OF PENFIELD STAFF
- PREPARATION OF A BASE MAP FROM MAPPING MADE AVAILABLE FROM THE TOWN OF PENFIELD



SITE AERIAL



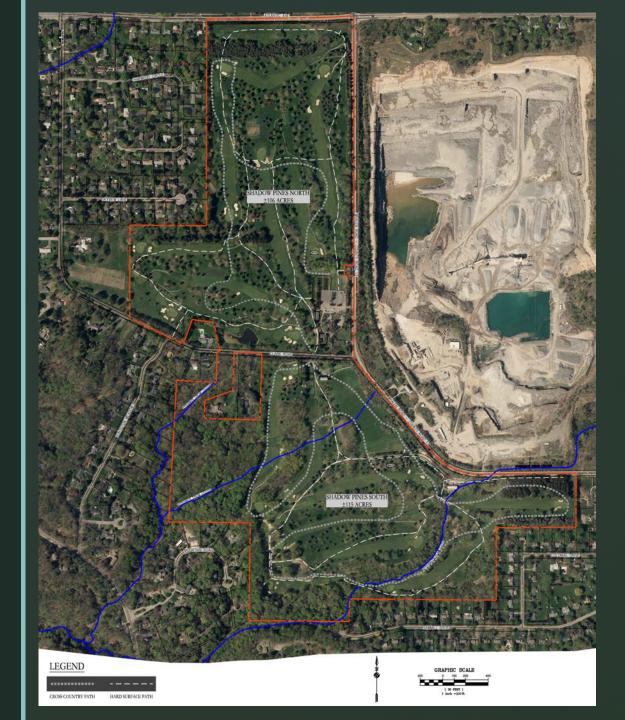
EXISTING NS CONDITIONS

SHADOW PINES OVERVIEW

- PROPOSED USES DEPICTED ON THE CONCEPTUAL MASTER PLAN:
 - MUNICIPAL RECREATION CENTER
 - DISC GOLF COURSE
 - PAVILION/ PICNIC AREA(S)
 - CROSS COUNTRY TRAIL(S) (RUNNING TRAILS)
 - CROSS COUNTRY SKIING / SNOWSHOE TRAILS
 - MOUTAIN BIKING AREA
 - BIKING TRAILS (NON-MOUNTAIN BIKE TRAILS)
 - WALKING / MULTI-USE TRAILS WITH LOOKOUT AREAS
 - FITNESS TRAIL WITH FITNESS STATIONS

LEGEND

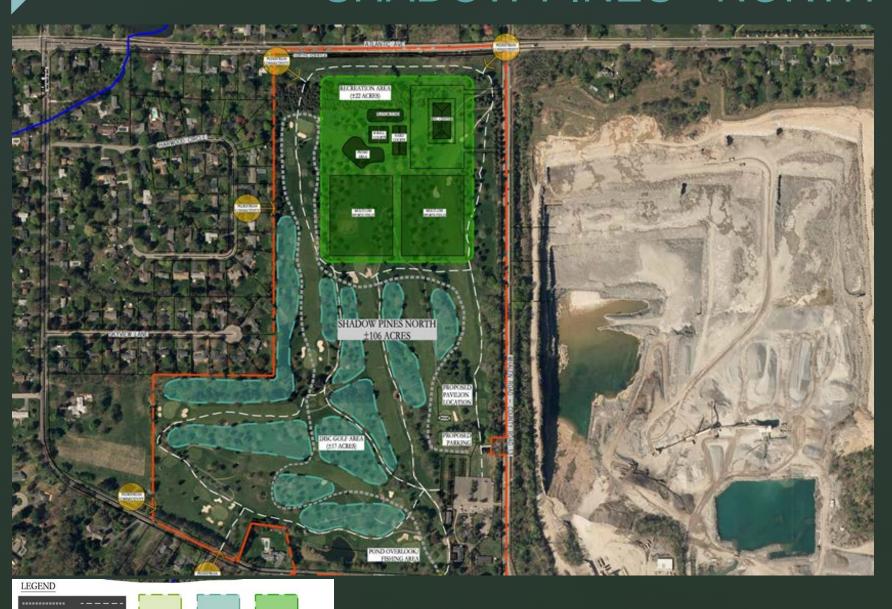
OVERALL PLAN



OVERALL SITE

- PROPOSED SHARED USES:
 - CROSS COUNTRY RUNNING TRAIL(S)
 - CROSS COUNTRY SKIING TRAIL(S)
 - WALKING TRAIL(S)
 - PASSIVE NATURE OBSERVATION
 - BIKING (NON-MOUNTAIN)
 - PICNIC/ PAVILION AREAS
 - MEADOW AREAS
 - ORIENTEERING

SHADOW PINES - NORTH

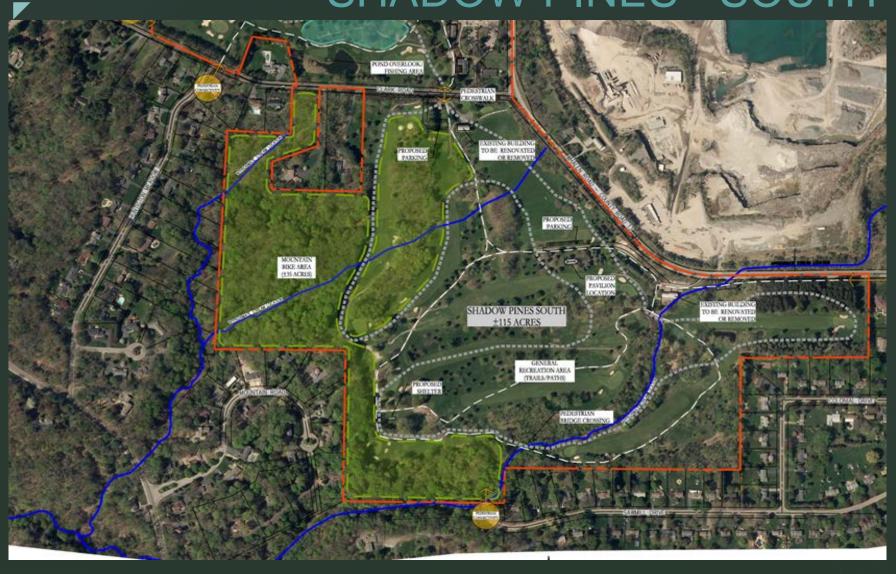


HARD SURFACE PATH

SHADOW PINES - NORTH

- PROPOSED USES SHADOW PINES NORTH:
 - MUNICIPAL RECREATION CENTER
 - HARD COURTS (TENNIS/ PICKLEBALL/ BASKETBALL)
 - VOLLEYBALL COURTS (SAND / GRASS)
 - PLAYGROUND
 - PICNIC AREA
 - MULTI-USE FIELD AREAS
 - DISC GOLF (9 OR 18 HOLE COURSE)
 - PARK PAVILION/ PICNIC AREA(S)
 - CROSS COUNTRY TRAIL(S)
 - CROSS COUNTRY SKIING TRAILS (NON-GROOMED)
 - BIKING (NON-MOUNTAIN)
 - WALKING TRAILS
 - FITNESS TRAIL WITH FITNESS STATIONS
 - ORIENTEERING
 - MEADOW AREAS

SHADOW PINES - SOUTH





SHADOW PINES - SOUTH

- PROPOSED USES SHADOW PINES SOUTH:
 - PARK PAVILION/ PICNIC AREA(S)
 - CROSS COUNTRY TRAIL(S)
 - CROSS COUNTRY SKIING TRAILS (GROOMED AND NON-GROOMED)
 - BIKING (NON-MOUNTAIN)
 - MOUNTAIN BIKING (SINGLE TRACK TRAILS)
 - WALKING TRAILS
 - ORIENTEERING
 - MEADOW AREAS
 - STREAM VIEW CORRIDORS / OVERLOOKS